

Overview

Address Community Needs

Protect affordable housing, reduce homelessness, support human services

Ensure Public Safety

Innovate law enforcement, resolve nuisances

Practice Stewardship

Attract jobs & commerce, invest in projects of value.

Advance Mobility

Rebuild roads, embrace transit and accessibility

Forge Partnerships

Reinforce relationships with JBLM, the Nisqually Indian Tribe, and other neighbors

Promote Prosperity

Attract jobs & commerce, invest in projects of value.

Build Community

Invest in parks & spaces, host events & programs, invite civic discourse.





CARES Act monies funded economic resilience, rent & utility assistance, and vital government services.

ARPA monies are funding programs in support of human services, youth, and equity.

Human Services



LPD's Behavioral Health Contact Team connects local homeless to services. LPD recently succeeded in convincing a resident that had been homeless for 30 years to accept shelter.

City Programs

Lakewood Community Collaboration

Behavioral Health Contact Team (BHCT)

Mental Health Resource Coordinator

Veteran's Treatment Court

CDBG & Home Housing Program

Rental Housing Safety Program

Partnerships

Aspen Court

Tacoma Rescue Mission

Habitat for Humanity

Catholic Community Services

Greater Lakes Mental Health

St Clare Hospital

Food Banks

P.C. Affordable Housing Initiative

Methadone Clinics

Living Access Support Alliance (LASA)

Homeownership of Tacoma

Rebuilding Together South Sound

Springbrook Connections

Community Health Care

Pierce County

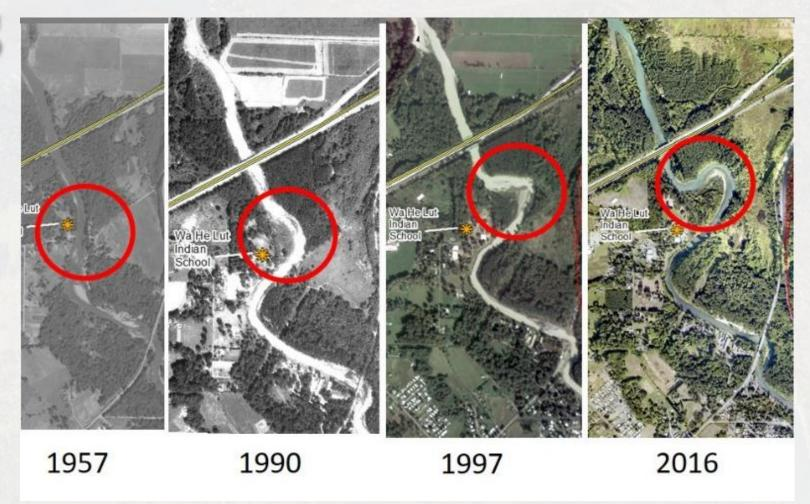
P.C. Homeless Housing Act



Tribal Relations

The City of Lakewood is working with the Nisqually Indian Tribe to address a threat to I-5 in the Nisqually Delta area.

Further, the City plans to introduce art and historical markers at Fort Steilacoom Park to commemorate the native history of the land.



Military Matters

The City is working with JBLM and the SSMCP on two major issues.

The "North Clear Zone" project involves clearing space around the McChord airfield.

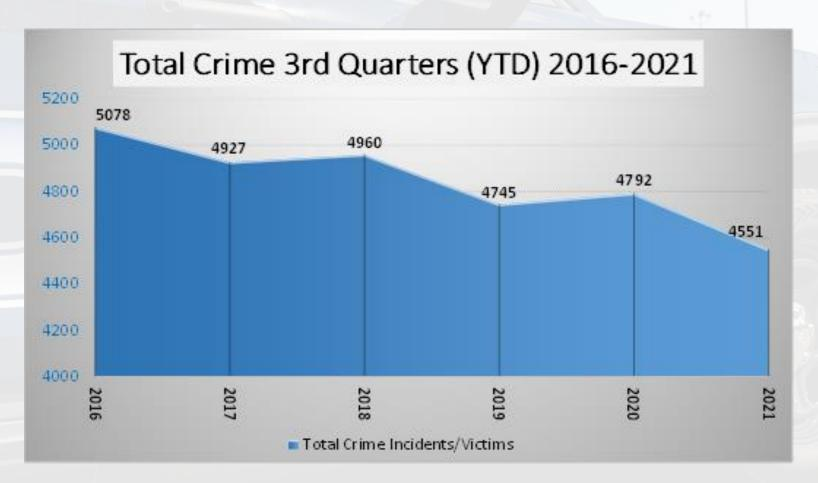
The City is also involved in legislative campaigning to help military spouses secure employment in Washington.





Crime Stats

The numbers tell the story - LPD is making a difference. Crime is dwindling lower every year, down 50% since the department's formation in 2005.





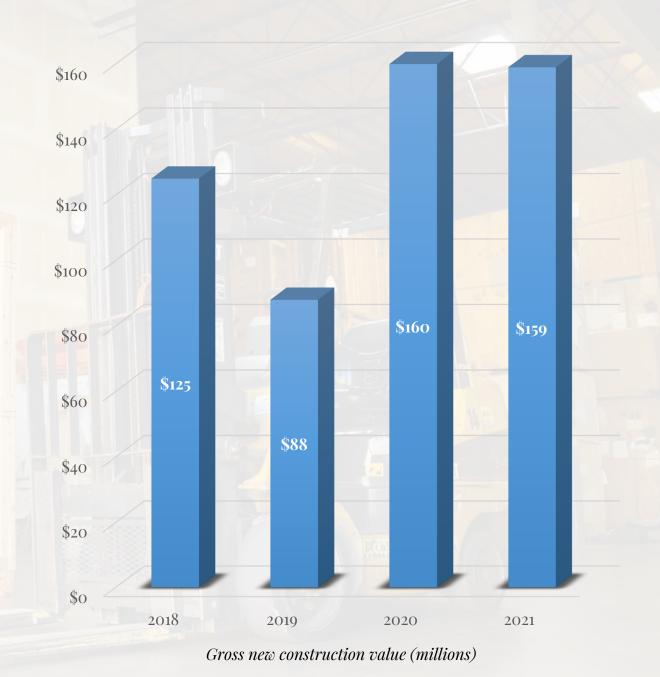
Body cameras will be issued to all LPD patrol officers to complement universal vehicle cameras.

LPD has hired a new class of 20 officers, which will help restore resources to neighborhood policing programs.



Record Investment

New commercial development, commercial remodels, new single-family homes, and residential remodels are the key factors in this surge of local investment and construction.



732 new businesses started in Lakewood in 2021; 138 new businesses net (594 expired).

Overall job growth is up 1.2% from last year.





Aero Precision is bringing 800+ great jobs to Lakewood, and the Woodbrook Business Park is attracting new investment.

Mixed-Use Development

The City has several transformative projects planned. The Lakewood Landing project will rejuvenate Pacific Highway, and the Lakewood Station District Subarea plan will build around a regional transit hub.



Big Plans







Downtown Area

New plans for the downtown area include a community park, pedestrian improvements, and other attractive features.

Lakewood Station


The Lakewood Station District Subarea plan calls for increased affordable housing around a regional transit hub.

International District

The International District will benefit from new investment into the Lakewood Station area and future road improvements.

Additional Housing

Lakewood was the first body to join the South Sound Housing Affordability Partners (SSHA³P) to advance policy to address access to affordable housing. Additionally, Lakewood's latest subarea plans are drawing developer interest.







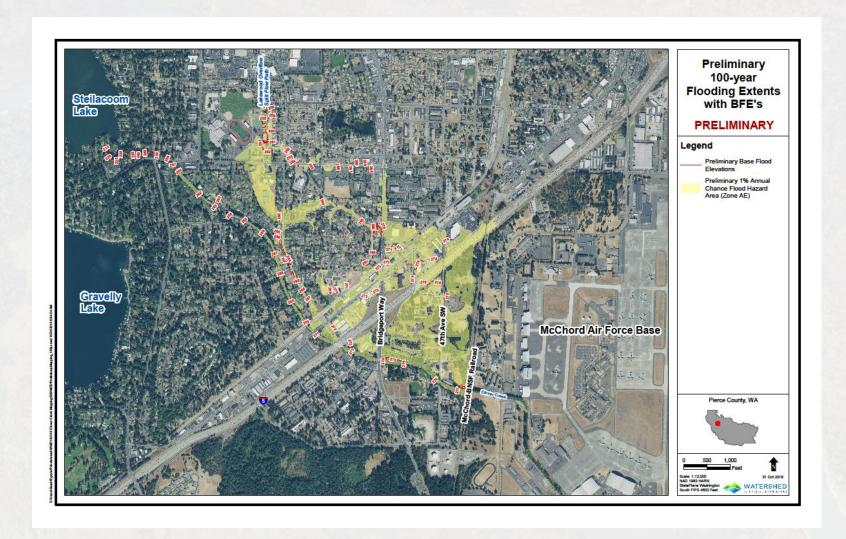
City Council adopted an "Energy & Climate Change" chapter into the City's Comprehensive Plan.

An ad hoc Tree Advisory Committee has been formed to suggest popular revisions to Lakewood's tree code.

Flood Risks


Recent analysis of the Clover Creek floodplain shows that a 100-year flood event may damage property and infrastructure in Lakewood.

The Springbrook and Hillside neighborhoods are likely to be affected. The City is just beginning the process to address and communicate the issue.





Constant Progress







JBLM North Access

Gravelly Lake Drive and
Washington Boulevard are being
totally rebuilt for traffic
efficiency and walkability.

Lakewood Station District

Improvements to 108th, 111th, and 112th support the vision of the Lakewood Station District subarea plan.

Steilacoom Boulevard

Sewer main repair is complete, and sidewalks are being added between Weller & Phillips near Custer Elementary.

2022 ~ 2023 CIP Projects



Legend

Signal Improvements: 84th St S/Pine St S

Hipkins Widening: Steilacoom Blvd ~ 104th St SW

JBLM - North Phase Two

Farwest Sidewalk Imp: 112th St SW - 92nd St SW

Phillips Rd Sidewalks: Agate Rd - Onyx Dr

Ardmore Dr/Whitman Ave/93rd St Widening

112th St Sidewalks: Gravelly Lake Dr - Highland

Current Construction

JBLM - North Phase One

Design Phase

100th St SW: Lakewood Dr - S Tacoma Way

Custer Rd: Bridgeport Way - 75th St SW

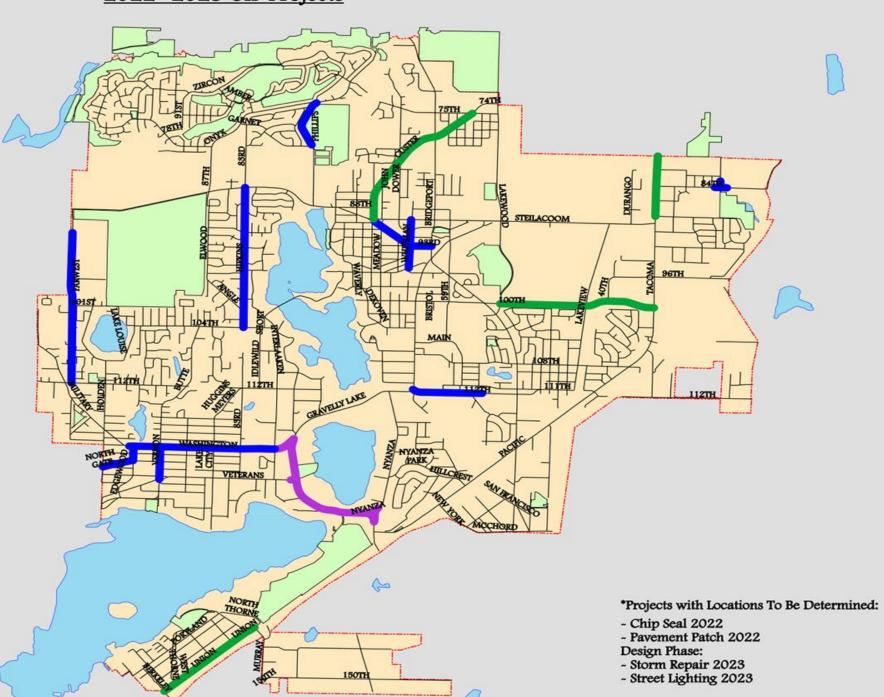
Custer Rd: Bridgeport Way ~ Steilacoom Blvd

Union Ave

S Tacoma Way: 88th St SW North to City Limits

---- Arterial Road

City Limits



Transportation Benefits District Bond Funded Projects STEILACOOM Legend 2023, Ardmore Dr/ Whitman Ave SW/ 93rd St SW 2023, Hipkins Rd SW: Steilacoom Blvd to 104th St SW 2024, Idlewild Rd SW: Idlewild School to 112th St SW 2024, 112th St SW: Idlewild Rd SW to Interlaaken Dr SW 2025, Interlaaken Dr SW: 112th St SW to Washington Blvd 2025, Nyanza Rd SW 2026, Mt Tacoma Dr SW: Interlaaken Dr SW to Whitman Ave Arterial Road **City Limits**



Exciting Events







Saturday Street Festivals

Four exciting street festivals will be held this summer in Colonial Plaza.

SummerFest

SummerFest is back! On July 23, Lakewood's marquee summer celebration returns.

Farmers Market

The Lakewood Farmers Market has moved to Tuesdays.

SNAP/EBT will be accepted.



A ramp to the beach will be built this year to improve accessibility at Lakewood's summertime hotspot.

A bridge now spans Chambers Creek, connecting Lakewood and University Place by trail.

Present Projects

- Harry Todd Park waterfront & playground
- Gateway Signs, Service Club Sign
- Springbrook Park purchase
- Fort Steilacoom Park barn removal, caretaker roof,
 Angle Lane South, and All-Abilities Playground.
- Pavilion Phase 2
- American Lake shelter, parking
- Chambers Creek trail & bridge
- Wards Lake Park acquisition
- Springbrook Park purchase, expansion

2022-2023 Projects

- American Lake Park expansion, parking
- Wards Lake Park expansion
- Fort Steilacoom Park -- Turf infields, Nisqually
 Indian Tribe partner projects
- Seeley Lake Improvements
- Gateway (84th and Tac Mall Blvd)
- Oakbrook Park improvements
- Park Sign Replacement
- Primley Playground replacement
- Chambers Creek Trail phase 2
- FSP Boundary Line adjustment
- FSP Caretaker house updates

